

# Routemapper Overview Guide

January 2020

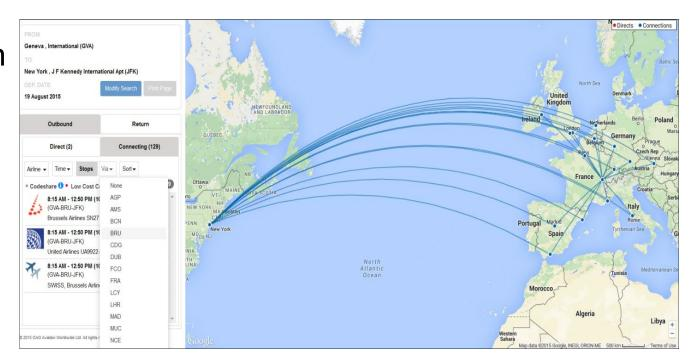


#### A visual Tool To See Routes & Connections

OAG

OAG's Routemapper shows routes and connections visually on an interactive map offering travelers easy access to accurate flight schedule information and helping to find the best way to reach their destination.

This powerful tool facilitates customer trip planning using OAG's comprehensive database of worldwide flight schedules.



# **Benefits of Routemapper**



- ✓ Great marketing tool to showcase Air route networks
  - ✓ Shows not only direct flights but with connections included, this expands the coverage so helps to promote a bigger network.
- ✓ Enable Airlines to provide a technologically sophisticated and visually interactive tool for their users to plan travel
- ✓ Increase online sales by linking the Routemapper to the Airlines ecommerce engine
- ✓ Aids in customer support by providing routes and schedules information to the user
- ✓ Valuable addition to web site content driving website traffic
- ✓ Minimizes software development and IT needs as maintenance and schedule updates handled by OAG
- ✓ Responsive tools means no investment required in a separate mobile tool
- ✓ Cost effective one fixed cost and does not matter how many searches or users.
- ✓ Multiple language support.

# Benefits of Routemapper Content For A Website



- Drives online traffic to a website which can be funneled to the ecommerce engine
  - On an average, Zurich Airport gets 30K unique visitors to the Routemapper on their website out of a total of about 265K visits per month
- A study done by OAG flightview in the past shows that Kansas City Airport and Myrtle Beach Airport saw a 30% reduction in customer support when they installed flight information web components on their websites
- A similar study showed that Raleigh Durham Airport saw a 15% increase in website traffic upon installing flight information web components on their website
- Another study showed that Kansas City Airport saw a 10-40 hours reduction in maintenance work per month when they outsourced the flight information web components to OAG flightview

# Routemapper Features To Achieve Marketing & Website Goals



- Configurable for different searches & filters
- Interactive Google maps
- Responsive design making it usable in any device form factor
- Available in English, German, French, Hungarian, Chinese, Japanese, Spanish, Portuguese and many other languages
- Integrate with booking sites by passing user's search criteria via APIs

# Many Configuration Options To Suit Your Needs



#### Route Mapper is Configurable:

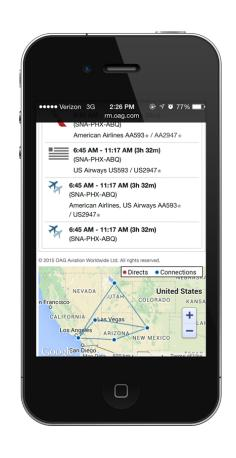
- Show/hide 'From', 'To', 'Via' searches
- Show/hide direct flights (red dots & lines)
- Show/hide connections (blue dots & lines)

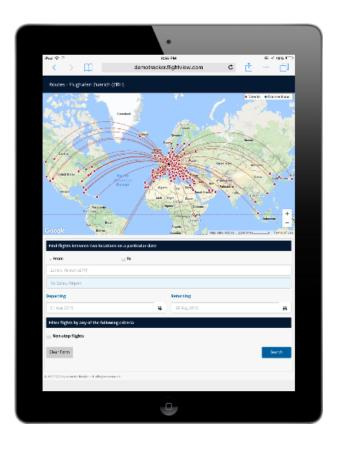
#### Filter Options:

- Include Codeshares
- Non-stop flights only
- Specific airlines
- Customizable to your branding and website look and feel
- Stacked (map on top) or side by side layout

# Responsive Design Makes It Usable On Any Device



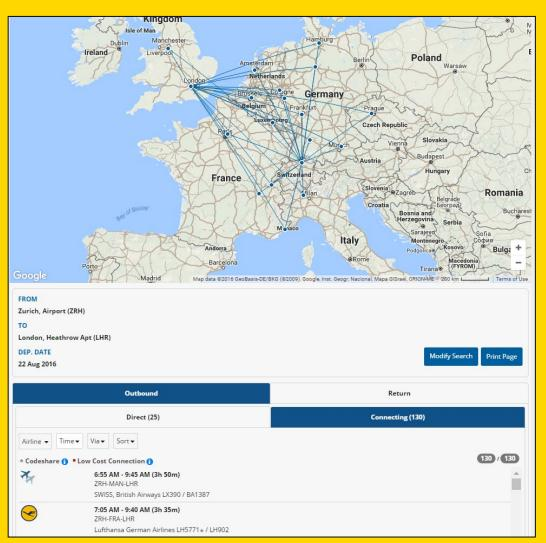




#### Select A Destination To See Routes

OAG

- Click on London in the map and view the direct or connecting routes to Zurich
- Results Panel: Shows
   Outbound and Return flights
   and within each of these,
   Direct & Connecting flights.
- Sort order is by earliest flight
- Here 25 direct flights and 130 connecting flights are listed in the grid and illustrated on the map.
- Codeshares and low cost connections are explicitly stated



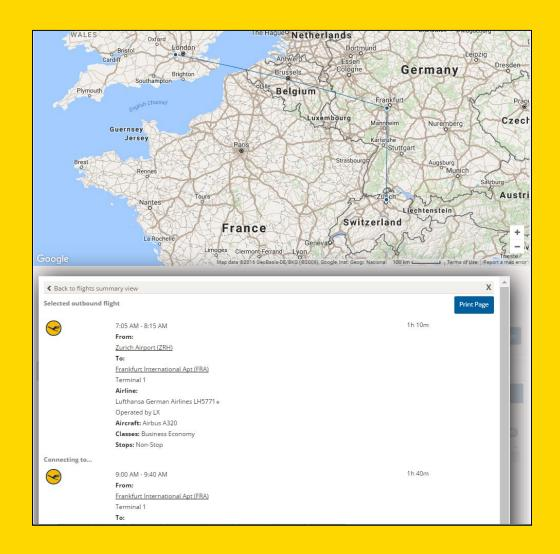
# Select A Flight To See Details

# OAG

 Click on the flight in the results grid and view actual connecting route on the map along with the full flight details for both legs in the results panel.

#### Details include:

 Depart/Arrival Times, Depart Apt, Terminal, To Airport, Airline + Flight Number, Operating Airline (if codeshare), Aircraft type, available Classes, Number of stops, Total Journey time



# Integrate With eCommerce Engine To Drive Online Sales

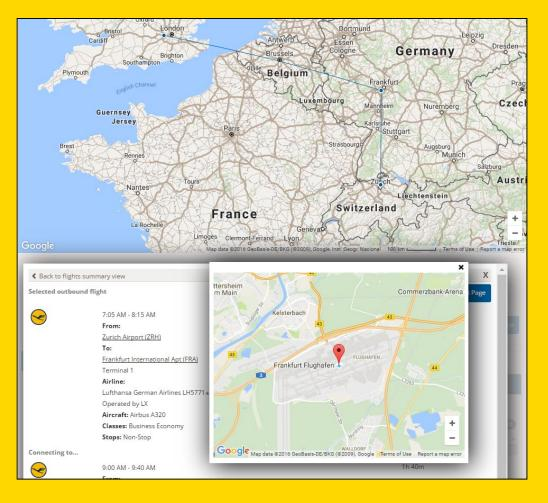


United Airlines 5856 Book a Flight  From: Tucson International Apt (TUS) To: Denver Intl Apt (DEN)	
Depart:	6:10 AM
Arrive:	9:10 AM
Duration:	2h 0m
Classes:	Economy
Aircraft:	Canadair Regional Jet

# Click On Airport For Nearby Points Of Interest


OAG

 Click on the airport link to open a map of the airport and the surrounding region so nearby train and bus stations can be seen along with any other points of interest around the airport.



### Results In The Grid Can Be Printed For Reference

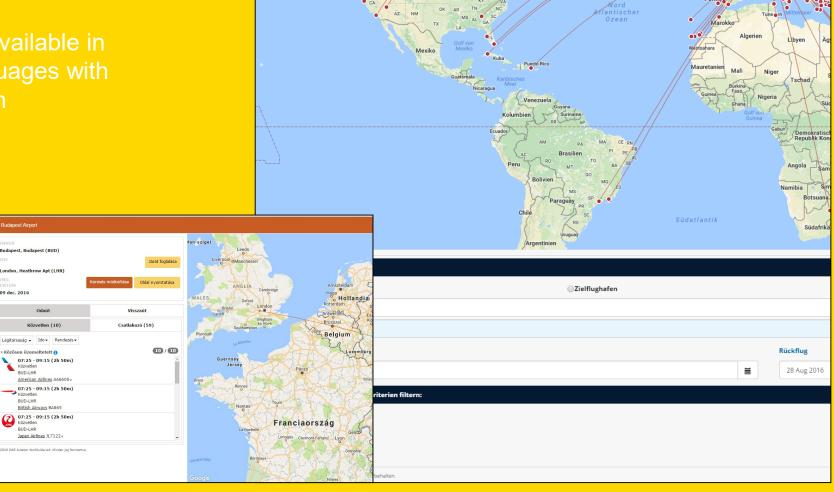




# Multi Language Availability



- Routemapper is available in the following languages with more coming soon
  - German
  - Hungarian
  - Spanish
  - Portuguese
  - Chinese
  - etc.



#### Flexible Date Search



Search For A Weekly or +/- 3 Days Schedule



